


Outline

/Project Objective
/Project Process
/Master Plan Vision
/Priority Directions
/The Master Plan
/Implementation

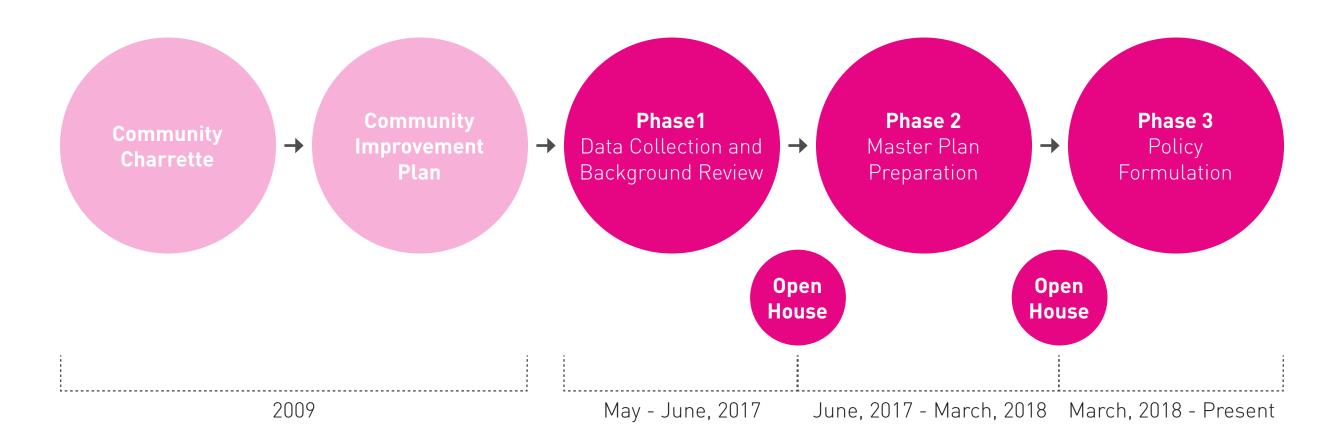


Project Objective

The Tannery District Sustainable Neighbourhood Master Plan establishes a comprehensive vision for the evolution of the Tannery District into a healthy, vibrant and sustainable neighbourhood.



Project Process



Master Plan Vision


Grounded in the ten One Planet Living Principles for measuring ecological and carbon footprint, the Tannery District promotes a healthy and vibrant sense of community, and a diverse mix of people, places, cultures and experiences. The Tannery District is an innovative, sustainable neighbourhood that celebrates its rich history as an industrial destination in the Town of Cobourg, while looking forward to the future. New development will integrate seamlessly into its surroundings, complementing and enhancing the area and the broader town while mitigating impacts on the community. A range of housing types and tenures ensure a diverse population can age-in-place and establish roots in the community. Compact blocks, a well-connected network of streets and trails, and convenient access to the train station encourage active living and promote alternative modes of transportation in all seasons and for all ages and abilities. Engaging and attractive parks and public spaces support both casual gathering and active recreation, within an extensive natural setting that prioritizes and celebrates ecological functionality and sustainability. All of these elements are founded on a strong local economy where neighbourhood entrepreneurs, artists, and other specialists complement the Downtown businesses, supporting a Town-wide culture of locally-sourced goods and services.



Priority Directions/ One Planet Living




Health and Happiness



Local and Sustainable Food



Zero Carbon Energy



Sustainable Water



Zero Waste



Land and Nature



Materials and Products



Culture and Community



Travel and Transport



Equity and Local Economy

The Master Plan



- Provide community facilities to support and encourage social events
- Incorporate elements of nature to promote mental, physical, and social health
- Provide open spaces for active and passive recreation
- Integrate educational elements to inform and celebrate sustainability
- Locate buildings to frame streets and open space to enhance comfort and safety
 - Prioritize pedestrian safety through the provision of complete streets
- Provide live/work opportunities to support a local creative economy 7



+/- 116m² Provide live/work units with a range of sizes



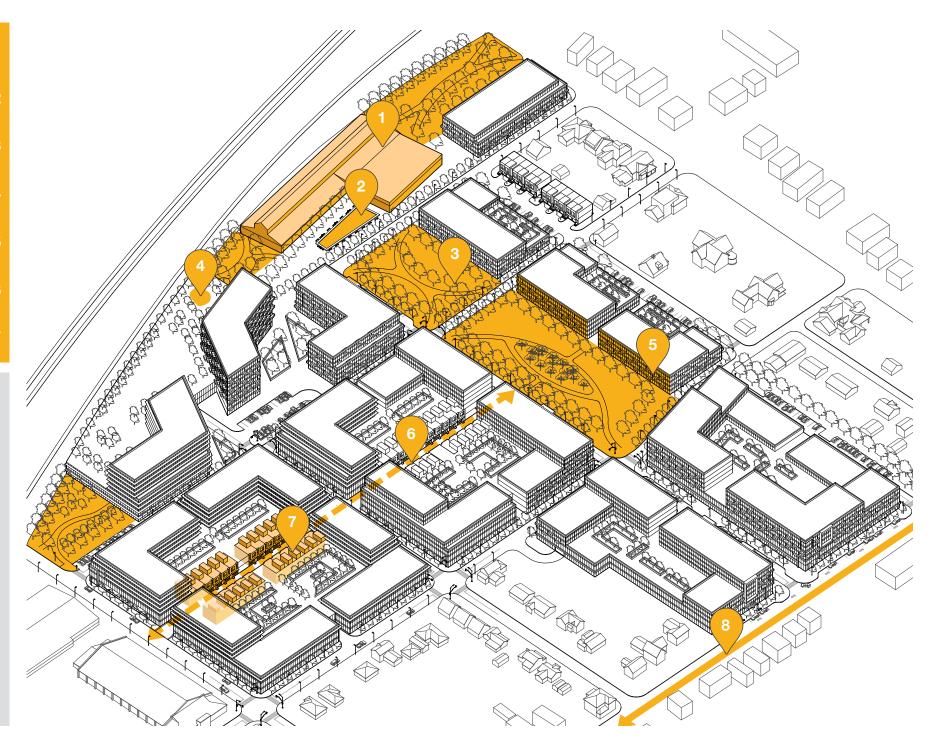
30% of the Tannery District will be open space

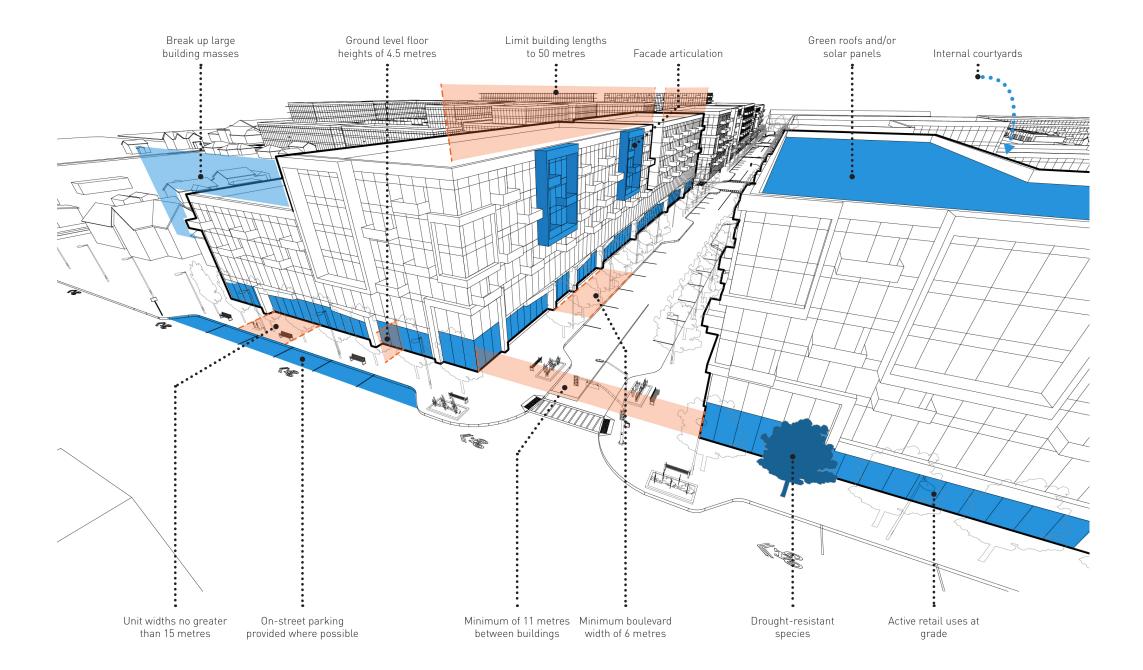


100% of plantings will be native species

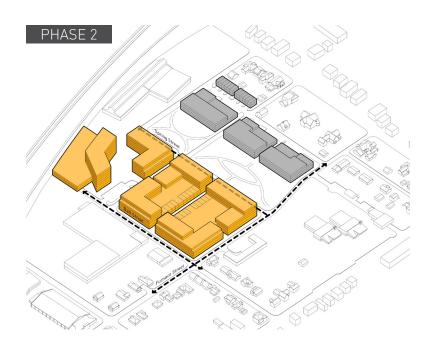


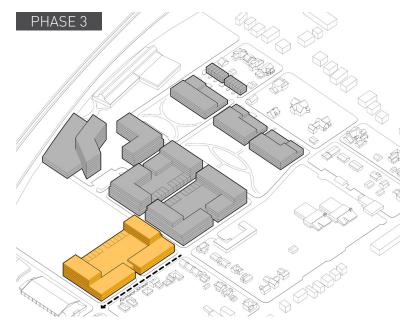
40% of the site will treed to enhance the urban tree canopy

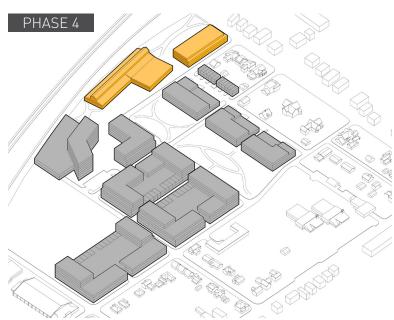


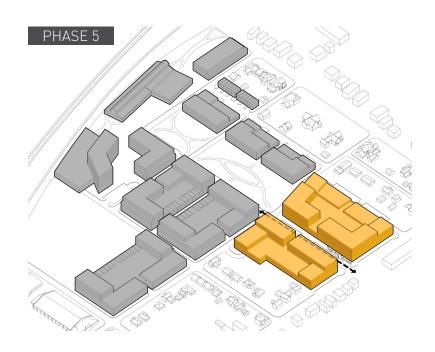


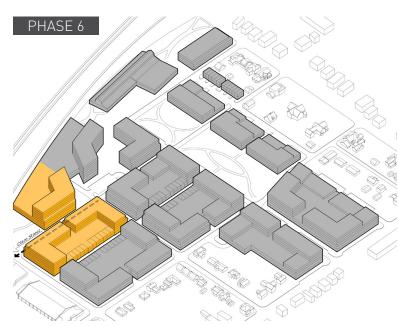












Implementation

- / Policy and Process
 Amendments
- / Operations and Maintenance
- / Education and Awareness
- / Future Studies and Detailed Design
- / Funding and Key Partnerships
- / Monitoring and Review

